# WYDOT Partnerships

Building Strong Transportation Together





### **Presentation Overview**

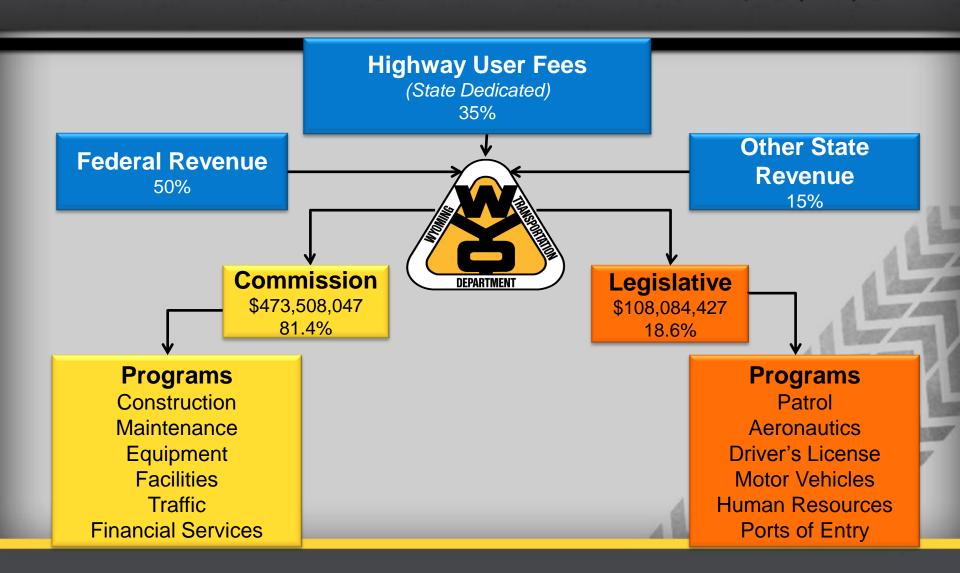
- Funding
- STIP Development and Overview
- District Projects/Updates
- PartnershipOpportunities





### **Funding**

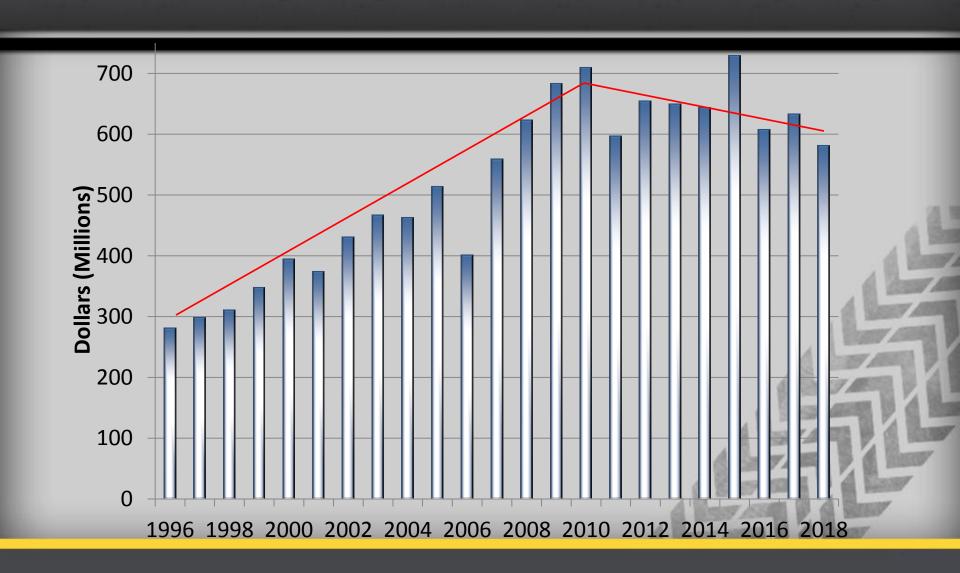
Fiscal Year 2018 - \$581,664,474





### **WYDOT Revenue Trend**

1996-2018





### State Transportation Improvement Plan

**Process Overview** 

### STIP Inputs

- Asset Management Systems
- Performance Measures
- Economic Development
- Long Range Transportation Plan
- Safety
- Budget



### Candidate Projects

- Highway Projects
- Rail Projects
- Public Transit
- Indian Reservation Road Projects (IRR)
- Federal Lands Projects
- Enhancement Projects (TAP)
- MPO TIP Projects
- Aeronautics Projects
- Off-system Projects
- Capital Projects
- Other Projects

### Public Input

- Transportation Commission
- Aeronautics
   Commission
- PSC Commission
- Transportation Alternative Program (TAP)
- Citizens
- Public Agencies
- Transportation Agencies
- MPO's
- Tribal Governments
- Federal Agencies
- Bureau of Indian Affairs
- Local Governments

### **Transportation Commission**

- Approves STIP
- Federal Highway
   Administration
   (FHWA) concurs in approval
- Federal Transit
   Authority concurs
   in approval



Final STIP Published



### **Highway Project Process**

### Planning Phase



# Design Phase



# **Contract Phase**

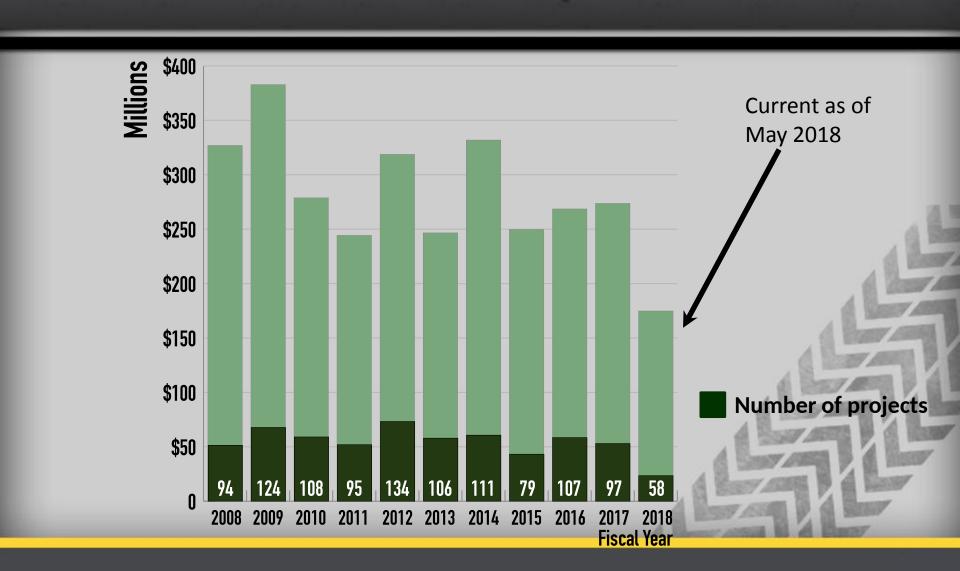
Includes STIP
Development,
Reconnaissance,
and Survey Phase
(with public input).

Includes the issuance of design plans, engineering studies, and final plans and specifications (public meetings when appropriate).

Includes
advertisement, public
bidding, award, and
construction (public
meetings when
appropriate).



# Number of Projects Let & Cost per Fiscal Year





# **STIP**An Explanation

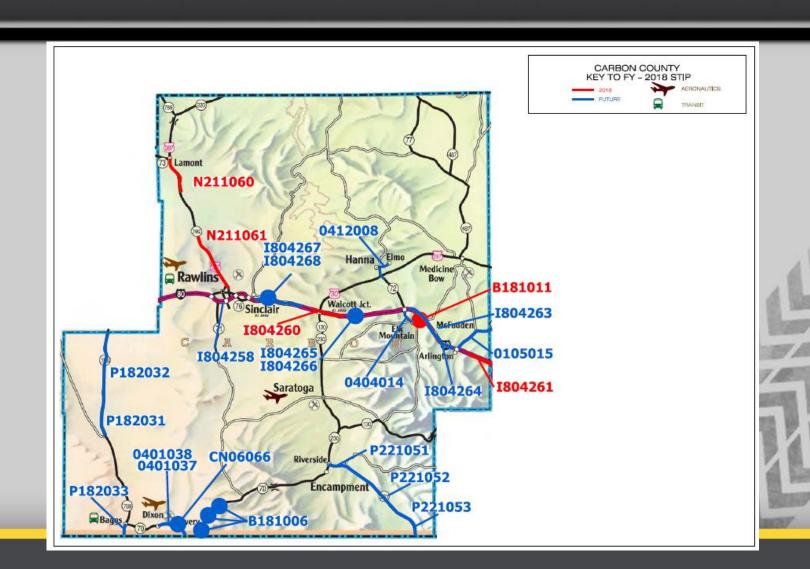
### What is in the STIP?

- •Highway Projects 6 year plan
- Transit Projects
- Aeronautic Projects
- Public Safety Communications Commission
   (PSCC) Projects



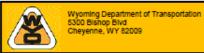
### STIP

An Explanation





### An Explanation



### STATE TRANSPORTATION IMPROVEMENT PROJECTS CONSTRUCTION

Carbon Fiscal Year 2018

Transportation Projects

Trans Comm	n					Begin End			Cost \$1000				
Dist	Project		General Location	Detail Location	LRS ID	RM	RM	Length	Character of Work	Federal	State	Other	Total
				STRUCTURE NO. AVC, AVD, AVE,									
2	NHPPI-BR 0.00	B181011	TRANSPORTATION DISTRICT 1	AVF, AVG, AVH, AVI, AVJ, AVK, AVL	80	258.95	258.95	0.00	STRUCTURE REPAIR	2,249	176	0	2,425
2	NHPPI 227.50	1804260	RAWLINS TO WALCOTT JUNCTION	FORT STEELE SECTION	80	227.50	233.76	6.26	PAVEMENT REHABILITATION	9,319	727	0	10,046
2	NHPPI 275.60	1804261	ELK MOUNTAIN TO LARAMIE	COOPER COVE SECTION	80	275.60	282.65	7.05	PAVEMENT REHABILITATION	7,567	591	0	8,158
2	SCP-TC 22.97	N211060	RAWLINS TO MUDDY GAP	LAMONT SECTION	21	22.97	32.99	10.02	ADDITIONAL LANES	0	6,507	0	6,507
2	SCP-TC 2.17	N211061	RAWLINS TO MUDDY GAP	RAWLINS NORTH	21	2.17	12.55	10.38	PAVEMENT REHABILITATION	0	4,451	0	4,451
			•										

FY TOTAL: 33.71 19,135 12,452 0 31,587

### Transit Projects

Trans Comm					$\top$	Funding		Cost \$1000			
Dist	Location	Eligible Provider				Source	Character of Work	Federal	State	Other	Total
2	RAWLINS	CARBON COUNTY SENIOR CENTER				STATE	CAPITAL/OPERATING/ADMIN/PM	0	40	21	61
2	BAGGS	ASSISTED CARE FACILITY				STATE	CAPITAL/OPERATING/ADMIN/PM	0	12	6	18
FY TOTAL:								0	52	27	78

### **Aeronautics Projects**

Aero Comm									Cost \$1000			
Dist	Location							Character of Work	Federal	State	Other	Total
1	DIXON							SEAL COAT AND MARK AIRSIDE PAVEMENTS	0	165	41	206
1	SARATOGA							SEAL COAT AND MARK AIRSIDE PAVEMENTS	0	266	66	332
2	RAWLINS							SEAL COAT AND MARK AIRSIDE PAVEMENTS	0	242	61	303
2	RAWLINS							CONDUCT PLANNING STUDY, MASTER PLAN	300	0	33	333
FY TOTAL:								300	673	202	1,174	



# Meet WYDOT: District 1 Contacts

**Tom DeHoff**District Engineer



District Headquarters 3411 S. 3rd St. Laramie, WY 82070 307-745-2100

Bob Ruwart
Transportation
Commissioner
(Laramie County)





# Meet WYDOT: District 1 Contacts

Ralph Tarango
District
Maintenance
Engineer



Tim Morton
District
Construction
Engineer



Capt. Tom Stoker Wyoming Highway Patrol



Dick
Demoney
District
Equipment
Supervisor



Randy
Griesbach
District Traffic
Engineer



Matt Murphy
Public
Relations
Specialist





### **Meet WYDOT:** Laramie County

### Resident Engineers



**Kevin Erickson** 



Wayne Shenefelt

### **Maintenance**



**Don Bridges** Area Supervisor



Tony Avila Cheyenne



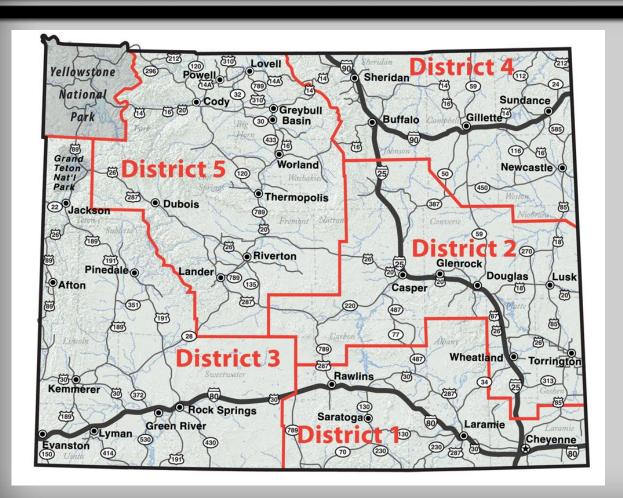
Brian Erickson
Pine Bluffs



Kraig Crawford
Cheyenne



# WYDOT Construction Districts



Most of Laramie County, including all four municipalities, is in District 1.

District 1 also includes
Albany County, most of
Carbon County and a
small part of Sweetwater
County.



# District 1 Draft STIP 2018-2024



# 





Prairie Avenue/Frontier Mall – Roundabout: \$1.8 million





Rail trail along the former Chicago, Burlington & Quincy Railroad: \$250,000






I-80 westbound, Central Avenue to Archer (MP 362-372) Mill, Overlay, Seal Coat: \$6.7 million






I-25 Road Closure System (MP 19-21) \$196,000





Parsley Bridge Damage Repair: \$90,000

Structure Work: \$201,000





I-25 overpass Sign Structure Repair: \$90,000






Cheyenne Greenway, Avenues Connector: \$282,500






WYO 211, Horse Creek Road (MP 8-17) Mill, Overlay, Chip seal: \$2.3 million






West Allison Crosswalk \$307,000





Central Avenue/I-180 Bridge Damage Repair: \$72,500





Epoxy Striping \$134,000



Converse Ave. (Pershing-Storey)



Dell Range (Yellowstone-College)



Storey Blvd. (Yellowstone-Ridge)



Yellowstone Rd. (Central-New Bedford)




# 





U.S. 85, Gun Barrel (MP 35-47) Mill, Overlay, Seal Coat: \$5 million





WYO 215, north of Pine Bluffs (MP 0.9 & 1.7)
Bridge Replacement: \$1.7 million





District-wide Projects

### Locations to be determined across District 1:

- Chip seal: \$1.7 million
- Contract patching: \$3.1 million
- Crack seal: \$500,000
- Slab repair: \$2.2 million
- Bridge rehab: \$4 million





# 






I-80, Between Archer and Burns Interchanges (MP 372-382) Crack and seat, Overlay, Seal Coat, Replace Two Structures: \$15.7 million






U.S. 85, Gun Barrel North (MP 47-52) Mill, Overlay, Seal Coat: \$1.9 million





U.S. 85, Meriden (MP 52-56) Mill, Overlay, Seal Coat: \$2.2 million





District-wide Projects

### Locations to be determined across District 1:

- Chip seal: \$930,000
- Contract patching: \$1.2 million
- Crack seal: \$500,000
- Slab repair: \$500,000
- Bridge rehab: \$2.2 million
- Bridge rehab/epoxy overlay: \$1 million
- Thermoplastic marking: \$270,000




# 






Warren Avenue (Lincolnway – 24<sup>th</sup> St.) Mill, Overlay, Seal Coat, ADA, Traffic Signals: \$2.4 million






I-25, Randall Ave – Horse Creek Interchange (MP 11.5-17) Slab Repair, Grind, Seal Coat: \$3.5 million





Cheyenne Marginal – Striping Tape: \$1.6 million





District-wide Projects

#### Locations to be determined across District 1:

- Chip seal: \$1 million
- Contract patching: \$1 million
- Crack seal: \$500,000
- Slab repair: \$600,000
- Bridge rehab: \$1.1 million
- Bridge rehab/epoxy overlay: \$1 million




# 






Central Avenue between Pershing and 22<sup>nd</sup> Street Mill, Overlay, Seal Coat: \$1 million





I-80 Parsley Blvd. Bridge Replacement: \$2.1 million





District-wide Projects

#### Locations to be determined across District 1:

- Chip seal: \$500,000
- Contract patching: \$800,000
- Crack seal: \$500,000
- Slab repair: \$500,000
- Bridge rehab: \$1.1 million
- Bridge rehab/epoxy overlay: \$500,000



# 





I-80, west of Pine Bluffs (MP 393-400) Level, Overlay: \$7 million






I-80 Service Road between Archer and Hillsdale (MP 0-7)

Overlay, Chip seal: \$2.4 million






WYO 223, Terry Ranch Road (MP 0-5.7) Overlay, Seal Coat, Bridge Replacement: \$4.1 million






Warren Avenue (24th St. to Pershing) Mill, Overlay, Seal Coat, ADA, Traffic Signals: \$820,000






WYO 215 between Pine Bluffs and Albin (MP 0-10) Mill, Overlay, Seal Coat: \$3.4 million





U.S. 30 Service Road near Pine Bluffs (MP 401-403) Mill, Overlay, Seal Coat: \$615,000





I-80, Roundtop – Central Avenue (MP 357-362) Slab Repair, Grind & Seal: \$3.4 million





District-wide Projects

#### Locations to be determined across District 1:

- Chip seal: \$1.4 million
- Contract patching: \$1.4 million
- Crack seal: \$500,000
- Slab repair: \$500,000
- Bridge rehab: \$1.5 million






# 





U.S. 30 from Pershing Blvd. to Union Pacific bridge (MP 365-370) Widen to five lanes, overlay: \$8.4 million





I-80, incl. Burns & Egbert interchanges (MP 382-393) Slab repair, seal, replace structures at MP 386: \$10.3 million





District-wide Projects

#### Locations to be determined across District 1:

- Chip seal: \$750,000
- Contract patching: \$1.2 million
- Crack seal: \$500,000
- Slab repair: \$500,000
- Bridge rehab: \$3.6 million





I-80 speed limit increase

- WYDOT plans to raise the speed limit on I-80 to 80 mph between Creston Jct. (Exit 187) and Rawlins/Johnson Road (Exit 209)

- I-80 east of Rawlins will remain at 75 mph



"Move over" law

- Drivers will need to move over or slow down for WYDOT & construction, utility, and local government vehicles parked on the side of the road
- The law is effective July 1.
- -This bill helps protect our workers!





"Move over" law

- New signs are being installed now





"Move over" law

#### **Old Signs**



#### **New Signs**

#### STATE LAW

CHANGE LANES FOR PARKED OR SLOW MOVING EMERGENCY AND OFFICIAL WORK VEHICLES



Sorting Traffic – I-25 & I-80

- For some wind events, WHP & WYDOT have sorted light & high-profile vehicles from other traffic
- -This is meant to prevent blowovers due to drivers ignoring closure warnings
- -This process has been used on I-25 in conjunction with the Colorado DOT





Future planning

- WYDOT is beginning the planning phase for two major projects:

-The reconstruction of the I-80/I-25 interchange in Cheyenne, and

-Widening I-80 to three lanes in each direction



License plate

- A new wildlife-themed license plate will be available by early 2019
- -Fees from the plate will go to the Wildlife Conservation Account in the State Highway Fund
- -The plate will cost an initial \$150 and then \$50 to renew
- -The final design is in development



- Funding Opportunities
- -Construction Partnerships
- -Supply Purchases









Funding Opportunities – Local Government Coordination

- Bridge Replacement Off System (BROS)
- Context Sensitive Amenities (CSAs)
- Industrial Road Program (IRP)
- Transportation Alternatives Program (TAP)
- Congestion Mitigation Air Quality (CMAQ)





**Funding Opportunities** 

- High Risk Rural Road Program (HRRR)
- Federal Lands Access Program (FLAP)
- Commission Road Improvement Program (CRIP)
- Public Transportation









**Construction Partnerships** 

- Sand & Chemical Snow Melt
- Aggregate Stockpiles
- Signs & Striping
- Chip Seal
- Sidewalk & Lighting
- Surveys & Environmental
   Conduit

- Recycled Asphalt Pavement
- Pavement
- Water & Sanitary Sewer Line
- Utility Upgrades
- Fence
- Turn Lanes



Supply Purchases – Piggybacking & Joint Bid

- Bulk Sodium Chloride
- Crack Sealing Material
- Survey Stakes
- Duty Jackets
- Work Wear
- Road Oil
- Drug & Alcohol Testing Services
- Solid & Liquid Anti-Icers
- Reflective Sheeting
- Fabricated Steel
- Propane

- Fuel (gasoline & diesel)
- Striping Paint
- Paint Beads
- Road Salt
- Vehicles
- Equipment



# Local Government Coordination

**Gregg Fredrick,** Chief Engineer

(307) 777-4484 | <u>Gregg.Fredrick@wyo.gov</u>

**Keith Fulton,** *Assistant Chief Engineer – Engineering and Planning* (307) 777-4484 | *Keith.Fulton@wyo.gov* 

Tom DeHoff, District Engineer

(307) 745-2144 | Tom.DeHoff@wyo.gov

Sara B. Janes Ellis, Local Government Coordinator

(307) 777-4438 | <u>Sara.Ellis@wyo.gov</u>



# Thank you! Let us know if we can help. Questions?