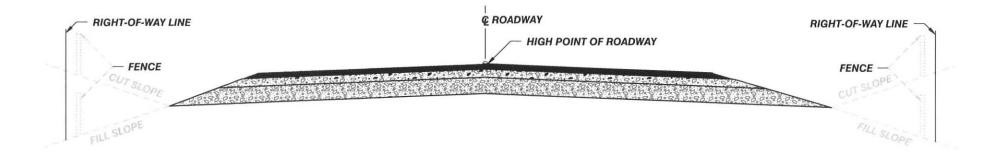
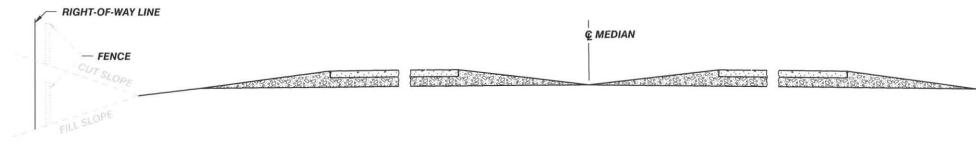
TYPICAL SECTION - TWO LANE HIGHWAY



TYPICAL SECTION - DIVIDED HIGHWAY



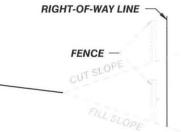
AGREEMENT REQUIREMENTS

AERIAL HIGHWAY CROSS SECTION

Low sag design clearance above the high point of the roadway.
Existing or proposed under-built facilities, including those by others.
Cross section view of the highway right-of-way indicating the location of poles or support structures relative to the roadway centerline or right-of-way lines

- BURIED HIGHWAY CROSS SECTION Cross section view of the highway right-of-way at the crossing, showing the depth

STATE OF WYOMING	PROJ. NO.	SHEET NO.	TOTAL SHEETS
File: C:[Users;diselfe	rt. DÖ 1.000 Documents MiCi	ROSTATION T	vpSection.dg



It is a section view of the highway information way at the closing, showing the depth of the facility relative to natural ground, roadway drainage ditch, and the roadway template.
If casing pipe or conduit is used, indicate by dimension where the casing will end.
If heavy wall thickness pipe is used instead of casing pipe, show where the heavy wall thickness pipe transitions back to normal thickness pipe.